
Bobcats Newsletter

15 August 2022







A couple of months ago, there were several sitings of rattlesnakes on CMC hikes. Of course, not all snakes are rattlesnakes, and the best thing to do is to give rattlesnakes

plenty of room. However, there is always the

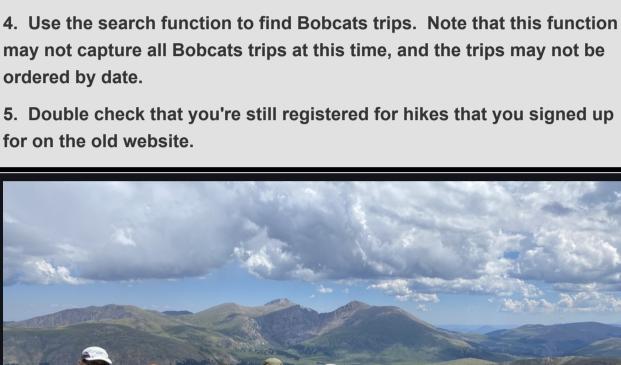
potential that someone may surprise a rattlesnake and experience a bite. Rich McAdams has put together a great overview of what (and what not) to do if someone gets bitten by a rattlesnake. It would be good idea to put a copy of this information in your first-aid kit.





minimum, it's essential to wear "hunter orange" or





5. Double check that you're still registered for hikes that you signed up

A Few Tips for Using the New

Website

2. Sign your waiver (even if you signed it a

1. Be flexible and patient.

month ago).





Tues, Aug 30, Whale Peak (13,078), Glacier Peak (12,853), and Sheep Mountain (12, 495) - REGISTER WITH LEADER, LIT for Jose Pacheco with Jim Guerra, Hike, C Difficult, 9.5 miles, 4500' elevation gain, 95 drive

Wed, Aug 31, Lawn and Crystal Lakes, Jeff Stevens, Hike, C Difficult, 15

Thur, Sept 8, Shelf and Solitude Lakes, Peter Langer and Sue Ahlberg,

Tues, Sept 13, <u>Lumpy Ridge "Hot Rocks" Loop</u>, Peter Langer and Sue

Ahlberg, Hike, Mod B, 7 miles, 1900' elevation gain, 9120' maximum

Wed, Sept 14, Roxborough to Ringtail to Indian Creek Key Exchange,

Hike, Difficult, 10 miles, 2300' elevation gain, 11,420' maximum elevation,

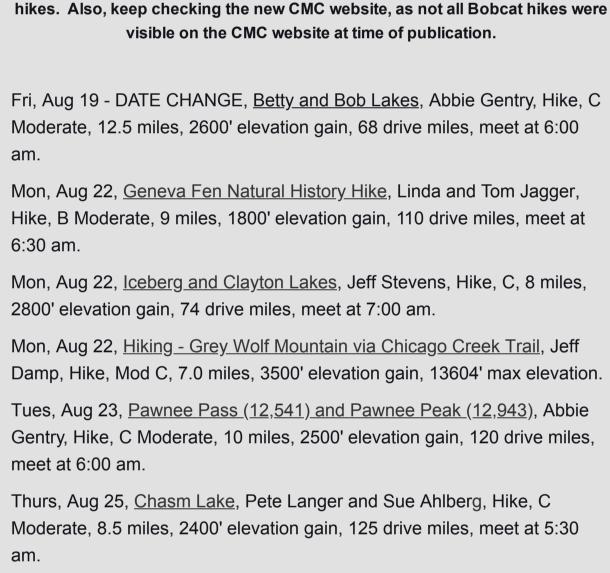
miles, 3300' elevation gain, 128 drive miles, meet at 6:00 am.

Sun, Aug 28, Leadville - Lake Anne (11,805), Abbie Gentry and Louise

elevation gain, 12,069 maximum elevation. Mon, Sept 19, Burning Bear Trail Through Hike and Burning Bear Peak Key Exchange, Linda and Tom Jagger, Hike, Difficult, 8 miles, 3100'

elevation gain, 12,069 maximum elevation.

Linda Jagger, Secretary (2025) Richard Schiebel, Treasurer (2025) Jim Guerra, Denver Council Liason (2024)



Campbell-Blair, Hike, B Difficult, 10 miles, 1401' elevation gain, 0 drive Mon, Aug 29, Buffalo Mountain 12,777, Jim Guerra, Hike, C Moderate, 6 miles, 3000' elevation gain, 115 drive miles, meet at 6:30 am.

- Wed, Sept 14, South Willow Creek Falls, Holly Myers, Hike, Mod B, 9 miles, 1354' elevation gain, 10, 105' maximum elevation, meet at 6:45 am. Mon, Sept 19, Burning Bear Trail Through Hike and Burning Bear Peak Key Exchange, Robbie and Durham Monsma, Hike, Difficult, 8 miles, 3100'
- Susan Quechenberger, Board Chair (2024) **Abbie Gentry, Newsletter (2024)** Sue Ahlberg, Trip Leader Manager (2025)

Bobcats Board



Bobcat Newsletter Submissions, click here

Who are the Bobcats? The Bobcats' mission is to ensure a variety of challenging CMC trips, mostly on weekdays, all year long, for our mostly age 50+ constituents. We don't have dues or

upcoming month's trips that have just been opened for registration. You can subscribe to this newsletter in the Email Newsletter Preferences section of your CMC Profile. We have 796 members

Manage your preferences | Opt out using TrueRemove™ Got this as a forward? Sign up to receive our future emails View this email online.

710 10th Street, Suite 200 Golden, CO | 80401 US

emma

"hunter pink" whenever you enter the backcountry during hunting season. That includes dogs too. For more information, click here.



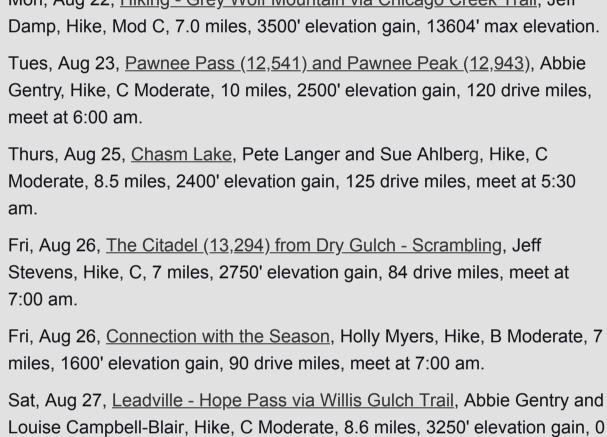












drive miles, meet at 7:00 am.

miles, meet at 7:30 am.

miles, meet at 6:00 am.

meet at 5:00 am.

Linda Jagger, Hike, Difficult B, 7.5 miles, 2169' elevation gain, 7868 maximum elevation, meet at 6:30 am.

elevation, meet at 7:00 am.

elections and we invite all CMC members to sign up for any Bobcats trip. The Bobcats publish an email newsletter on the 15th of each month, which includes the

This email was sent to . To continue receiving our emails, add us to your address book.

3. Double check that you're still registered for hikes that you signed up for on the old website.



obtain a Denver Group C hiking

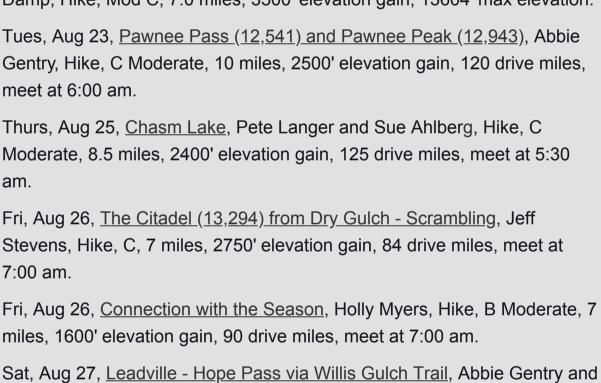
Backpacking School. It's held on five

classification and to take

Tuesday evenings and five sessions in the field (on students' choice of

Thursdays, Saturdays, or Sundays). **Click here** for more information.





Wed, Sept 14, Roxborough to Ringrail to Indian Creek Key Exchange, Robbie Monsma, Hike, Difficult B, 7.5 miles, 2169' elevation gain, 7868 maximum elevation, meet at 6:30 am.



Share this email: